

Science Planning & Sequence Team

## SATURN TARGET WORKING TEAM

**Rev 275 Segment Legacy Package** 

Segment Boundary: May 18, 2017 – May 23, 2017 2017-138T19:21 – 2017-143T12:41 (SCET)

Integration Began 07/18/2016 Segment Delivered to S99 Sequence 10/26/16 Lead Integrator was Kyle Cloutier

Legacy Package Assembled by Kyle Cloutier

# **Table of Contents**

•	Seg	ment Overview and Final Products	3 - 12
	_	Summary	4
	_	Final Sequenced SPASS (Science Planning Attitude Strategy Spreadsheet)	5
	_	Final Sequenced SMT (SSR Management Tool) Reports	6
	-	Segment Geometry	7 - 8
		Overview	7
		Solar Geometry ORS Boresight Concerns	8
	_	Periapse Quicklooks	9
	_	Daily Science Highlights	10 - 12
•	Seg	ment Integration Planning	13 - 23
	_	Timeline Gaps & Suggested Observations	14
	_	Initial SMT (SSR Management Tool) Reports	15
	_	Waypoint Selection	16 – 17
		Options Considered	16
		Waypoints Chosen	17
	-	Sequence handoff notes	18 - 20
	_	Liens on sequence development/execution	21 - 22
	_	RBOT summary	23

#### \* N.A. = Slide present but content not available.

K. Cloutier

# **Segment Overview and Final Products**

- Cassini's 5th proximal periapse. Periapse science focused on the Radio Science Subsystem and CDA.
  - This was among the **best opportunities** in the Cassini Mission lifetime to conduct radio occultations of Saturn's ring system and run a gravity experiment to characterize Saturn's gravitational field with unprecedented detail.
  - During ring plane crossing, CDA measured large particles close to the ring plane, detecting the flux and composition of the large grains.
- ORS solar viewing constraints impacted science placement, but no CMT constraint management was required during the occulted period since Radio Science was prime at that time.
- This segment contained a "jumpstart" period. Due to the challenging geometry and unique science of this phase of the mission, the timeline for the days around periapse was decided in advance of full segment integration. Detailed pointing analysis, constraint checking, and reaction-wheel bias optimization (RBOT) was performed on the periapse period. No changes were required following this analysis, due to relaxed constraints.

# **Final Sequenced SPASS**

Saturn 275 Legacy

	Request	Riders	Start (SCET)	Start (Epoch) D	Juration	End	Primary	Secondary	Comments
	SATURN_275 Segment		2017-138T19:21:00	0	04T16:53:00	2017-143T12:14:00			
	SP_274SA_WAYPTTURN138_PRIME		2017-138T19:21:00	0	00T00:40:00	2017-138T20:01:00	ISS_NAC to Saturn	NEG_X to NSP	
	NEW WAYPOINT		2017-138T20:01:00	0	00T12:50:00	2017-139T08:51:00	ISS_NAC to Saturn	NEG_X to NSP	
<u>e</u> l	ISS_274SA_LIMBINT001_PRIME	U, V	2017-138T20:01:00	0	00T01:40:00	2017-138T21:41:00	ISS_NAC to Saturn	NEG_X to NSP	
્રુવ	VIMS_274SA_GLOBMAP001_PRIME	C, U	2017-138T21:41:00	0	00T10:30:00	2017-139T08:11:00	ISS_NAC to Saturn	NEG_X to NSP	
<b>U</b> -	Apoapse Per = 6.4 d, inc =		2017-138T21:59:51	0	00T00:00:01	2017-138T21:59:52			
	SP_275EA_DLTURN139_PRIME		2017-139T08:11:00	0	00T00:40:00	2017-139T08:51:00	XBAND to Earth	NEG_X to NSP	
	NEW WAYPOINT		2017-139T08:51:00	0	00T11:04:00	2017-139T19:55:00	XBAND to Earth	NEG_X to NSP	
							POS_Z to DELTA_H (0.0,0.0,-64.0		
	ENGR_275SC_KPTYBIAS139_PRIME		2017-139T08:51:00			2017-139T10:21:00	deg. offset)	NEG_X to Sun	
	SP_275EA_C34BWGSEQ139_PRIME	C, R	2017-139T10:21:00		00T09:00:00	2017-139T19:21:00	XBAND to Earth	Rolling	
	SP_275SA_WAYPTTURN139_PRIME		2017-139T19:21:00	_	00T00:34:00	2017-139T19:55:00	ISS_NAC to Saturn	POS_Z to NSP	
	NEW WAYPOINT		2017-139T19:55:00	0	00T12:56:00	2017-140T08:51:00	ISS_NAC to Saturn	POS_Z to NSP	
			2017 120710 55.00		00701-05-00	2017 120721-00-00	UVIS_FUV to 101.287/-16.716	DOG 7 to NGD	
	VIMS_275SA_ALPCMAOCC001_PIE CIRS_275SA_MIRTMAP001_PRIME	U V	2017-139T19:55:00 2017-139T21:00:00			2017-139T21:00:00 2017-140T08:11:00	(0.258,0.0,0.0 deg. offset) CIRS FP3 to Saturn	POS_Z to NSP POS_Z to NSP	
<b>G</b> –	SP 275EA DLTURN140 PRIME	V	2017-139121:00:00 2017-140T08:11:00		00T11:11:00 00T00:40:00	2017-140T08:11:00 2017-140T08:51:00	XBAND to Earth	POS X to 10.23/-33.96	
5	NEW WAYPOINT		2017-140108:11:00 2017-140T08:51:00			2017-140108:51:00 2017-140T20:01:00	XBAND to Earth	POS_X to 10.23/-33.96	
	SP_275EA_YGAP140_PRIME		2017-140108:51:00	-	00T01:30:00	2017-140T20:01:00	XBAND to Earth	POS_X to 10.23/-33.96	
	SP_275EA_TGAP140_PRIME	с	2017-140T08:51:00		00T09:00:00	2017-140T19:21:00	XBAND to Earth	POS_X to 10.23/-33.96	MIMI. NEG_Y to Saturn (0,0,-9.5)
	SP_275SA_WAYPTTURN140_PRIME	č	2017-140T19:21:00	-	00T00:40:00	2017-140T20:01:00	ISS NAC to Saturn	POS Z to NSP	Minini N26_1 to Satari (6,6, 5.5)
	NEW WAYPOINT		2017-140T20:01:00		00T17:56:00	2017-141T13:57:00	ISS NAC to Saturn	POS_Z to NSP	
	CIRS 275SA MIRMAP001 PRIME	U, V	2017-140T20:01:00		00T12:00:00		CIRS FP3 to Saturn	POS Z to NSP	
	VIMS_275SA_NHEMMAP001_PRIME	C, I, U	2017-141T08:01:00		00T05:03:00	2017-141T13:04:00	ISS NAC to Saturn	POS_Z to NSP	
<b></b>	SP 275EA DLTURN141 PRIME	R	2017-141T13:04:00		00T00:40:00	2017-141T13:44:00	XBAND to Earth	NEG Y to NSP	
	SP_275EA_DLTURN441_PRIME	R	2017-141T13:44:00	0	00T00:13:00	2017-141T13:57:00	XBAND to Earth	POS_X to 230.3/63.6	
Jumpstart	NEW WAYPOINT		2017-141T13:57:00	0	01T03:47:00	2017-142T17:44:00	XBAND to Earth	POS_X to 230.3/63.6	
S I	SP_275EA_YGAP141_PRIME	R	2017-141T13:57:00	0	00T01:17:00	2017-141T15:14:00	XBAND to Earth	POS_X to 230.3/63.6	
2	SP_275EA_C34BWGRSS141_PRIME	C, M, R	2017-141T15:14:00	0	00T05:45:00	2017-141T20:59:00	XBAND to Earth	POS_X to 230.3/63.6	Collaborative Rider(s): CDA. RSS Gravity
	SP_275EA_M34BWGRSS141_PRIME	M, R	2017-141T20:59:00	0	00T05:23:00	2017-142T02:22:00	XBAND to Earth	POS_X to 230.3/63.6	Collaborative Rider(s): CDA. RSS Gravity
5	RSS_275RI_PERIOCC001_PRIME	M, R	2017-142T02:22:00	0	00T02:07:00	2017-142T04:29:00	XBAND to Earth	POS_X to 230.3/63.6	Collaborative Rider(s): CDA
	Periapse R = 1.043 Rs, lat		2017-142T03:14:27	0	00T00:00:01	2017-142T03:14:28			
0	SP_275EA_G70METRSS142_PRIME	C, M, R	2017-142T04:29:00		00T02:18:00	2017-142T06:47:00	XBAND to Earth	POS_X to 230.3/63.6	Collaborative Rider(s): CDA. RSS Gravity
7	RSS_275RI_INGOCC001_PRIME	M, R	2017-142T06:47:00		00T04:35:00	2017-142T11:22:00	XBAND to Earth	POS_X to 230.3/63.6	Collaborative Rider(s): CDA
	RSS_275RI_EGROCC001_PRIME	M, R	2017-142T11:22:00	0	00T05:57:00	2017-142T17:19:00	XBAND to Earth	POS_X to 230.3/63.6	Collaborative Rider(s): CDA
Kev							ISS_NAC to Saturn (-10.0,-8.0,0.0		
3	SP_275SA_WAYPTTURN142_PRIME		2017-142T17:19:00	0	00100:25:00	2017-142T17:44:00	deg. offset)	NEG_Z to NSP	
4	NEW WAYPOINT		2017 142717 44.00	<u> </u>	00700-47-00	2017 142702-21-00	ISS_NAC to Saturn (-10.0,-8.0,0.0		
	UVIS_275SA_AURSLEW001_PRIME		2017-142T17:44:00 2017-142T17:44:00		00T08:47:00 00T03:54:00	2017-143T02:31:00 2017-142T21:38:00	deg. offset) UVIS_FUV to Saturn	NEG_Z to NSP NEG_Z to NSP	
	VIMS 2755A ALPORIOCC002 PRIME		2017-142T21:38:00		00T03:34:00 00T01:10:00	2017-142121:58:00	VIMS_IR to 88.793/7.407	POS_X to 1.899/-21.897	
	UVIS_275SA_AURNSTARE001_PRIME		2017-142121:38:00		00T03:16:00	2017-142122:48:00	UVIS FUV to Saturn	NEG Z to NSP	
	SP_275EA_DLTURN143_PRIME		2017-142122:48:00		00T00:27:00	2017-143T02:31:00	XBAND to Earth	POS_X to 190.83/33.128	
	NEW WAYPOINT		2017-143T02:31:00		00T10:23:00	2017-143T12:54:00	XBAND to Earth	POS_X to 190.83/33.128	
			2011-1-101-02.021.00		00110120100	2027 2131 12:34:00	POS Z to DELTA H (0.0,0.0,-56.0	- 00_A 10 100.00/00.120	
	ENGR_275SC_KPTYBIAS143_PRIME		2017-143T02:31:00	0	00T01:28:00	2017-143T03:59:00	deg. offset)	NEG_X to Sun	
	SP 275EA G70METSEQ143 PRIME	с	2017-143T07:14:00			2017-143T12:14:00	XBAND to Earth	Rolling	
	K. Cloutier 🛛 🗖 🤇	`. П	1C 1						- 07/31/2017 -
		cience P	lanning & Sequence	CASSINI		5			01/01/2011

#### DATA VOLUME SUMMARY --- TRANSFER FRAME OVERHEAD INCLUDED (80 BITS PER 8800-BIT FRAME)

				OBSERVATION_PERIOD						DOWNLINK_PASS							
				Ρ4						   RECORDED   			PLAYBACK				
DOWNLINK PASS NAME	Start doy <u>hh:mm</u>	End   doy <u>hh:mm</u>	START (Mb)	SCI (Mb)	HK+E (Mb)	TOTAL (Mb)	CPACTY (Mb)	MRGN (Mb)	   OPNAV   (Mb)	SCI (Mb)	ENGR (Mb)	TOTAL (Mb)	CPACTY MARG (Mb) (Mb	-	RGN (%)	CAROVR (Mb)	
SP_275EA_C34BWGSEQ139_PRIME SP_275EA_C70METSEQ140_PRIME SP_275EA_C34BWGRSS141_PRIME SP_275EA_M34BWGRSS141_PRIME SP_275EA_G70METRSS142_PRIME SP_275EA_G70METSEQ143_PRIME	140 10:21 141 15:14 141 20:59 142 04:29	140 19:21 141 20:59 142 02:22 142 06:47	0 1501 0 745 1034 1063	1792 1326 917 0 507 844	64 63 84 0 9 103	1856 2890 1001 745 1550 2010	3322 3322 3322 3322 3322 3322 3322	1467 432 2321 2577 1772 1312	0 0 0 0 0	497 497 210 636 249 126	53 53 34 32 14 29	2405 3440 1245 1413 1812 2166	904 -1501 3855 415 500 -746 378 -1035 750 -1063 1801 -365	432 617 202 202 202 202 202	4% 5% 3% 3% 3% 3%	1501 0 745 1034 1063 365	

DATA VOLUME REPORT --- TRANSFER FRAME OVERHEAD NOT INCLUDED

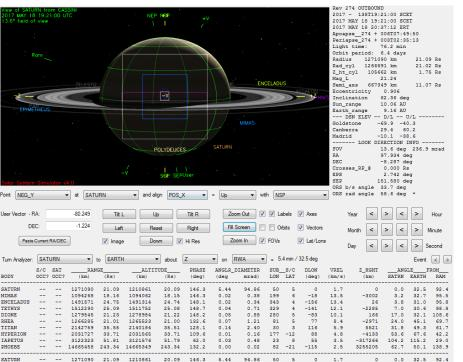
Event	Start doy <u>hh:mm</u>	End doy <u>hh:mm</u>	CAPS (Mb)	CDA (Mb)	CIRS (Mb)	INMS (Mb)	ISS (Mb)	MAG (Mb)	MIMI (Mb)	RADAR (Mb)	RPWS (Mb)	UVIS (Mb)	VIMS (Mb)	PROBE (Mb)	ENGR (Mb)	TOTAL (Mb)
OBSERVATION_NOR SP_275EA_C34BWGSEQ139_PRIME DAILY TOTAL SCIENCE			0.0 0.0 0.0	28.5 17.0 45.4	76.5 86.4 162.9	5.4 3.2 8.7	250.0 0.0 250.0	26.8 16.0 42.8	46.2 27.5 73.7	0.0 0.0 0.0	562.0 337.0 899.0	220.1 4.9 225.1	560.0 0.0 560.0	0.0 0.0 0.0	63.0 0.0 63.0	1838.6 492.1
OBSERVATION_NOR SP_275EA_C70METSEQ140_PRIME DAILY TOTAL SCIENCE	140 10:21	140 10:21 140 19:21 140 19:21	0.0 0.0 0.0	28.3 17.0 45.3	161.0 86.4 247.4	5.4 3.2 8.6	0.0 0.0 0.0	26.7 16.0 42.7	45.9 27.5 73.4	0.0 0.0 0.0	561.6 337.0 898.6	125.2 4.9 130.1	0.0	0.0 0.0 0.0		1376.8 492.1
OBSERVATION_NOR SP_275EA_C34BWGRSS141_PRIME SP_275EA_M34BWGRSS141_PRIME DAILY TOTAL SCIENCE	141 15:14 141 20:59		0.0 0.0 0.0 0.0	37.5 21.7 28.2 87.4	122.8 51.3 0.0 174.1	7.2 2.1 2.6 11.9	50.0 0.0 0.0 50.0	35.4 10.2 32.0 77.6	60.8 22.3 23.5 106.7	0.0 0.0 0.0 0.0	93.2 97.7 540.5 731.4	61.8 3.2 3.0 67.9	440.0 0.0 0.0 440.0	0.0 0.0 0.0 0.0	83.1 0.0 0.0 83.1	208.5
OBSERVATION_NOR SP_275EA_G70METRSS142_PRIME DAILY TOTAL SCIENCE	142 04:29	142 04:29 142 06:47 142 06:47	0.0 0.0 0.0	31.9 9.7 41.6	0.0 14.0 14.0	10.2 0.8 11.0	0.0 0.0 0.0	15.1 16.4 31.4	13.2 9.9 23.1	0.0 0.0 0.0		0.0 1.3 1.3	0.0 0.0 0.0	0.0 0.0 0.0		511.2 246.5
OBSERVATION_NOR SP_275EA_G70METSEQ143_PRIME DAILY TOTAL SCIENCE	143 07:14	143 07:14 143 12:14 143 12:14	0.0 0.0 0.0	104.1 18.9 123.0	24.3 54.0 78.3	8.8 1.8 10.6	32.5 0.0 32.5	50.4 8.9 59.3	83.0 15.3 98.3	0.0 0.0 0.0	281.7 23.6 305.2	131.6 2.7 134.4	120.0 0.0 120.0	0.0 0.0 0.0	102.2 0.0 102.2	

K. Cloutier

6

## **Segment Geometry**

Saturn 275 Legacy

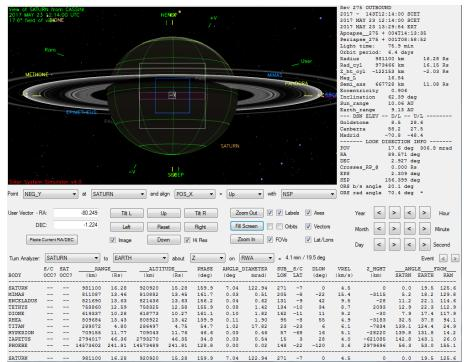


	Saturn Range	Phase Angle	Sub-S/C Lat.
Segment Start	21.09	146.3	5
Apoapse	21.11	145.6	5
Periapse	1.04	34.3	-6
Segment End	16.28	159.9	-7

Segment Start: 2017-138T19:21

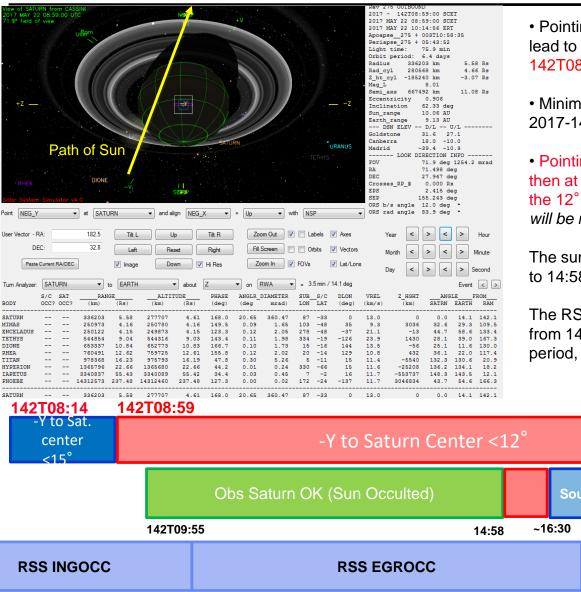
Apoapse: 2017-138T21:59:51 (not pictured) Periapse: 2017-142T03:14:27 (not pictured)

## Segment End: 2017-143T12:14



07/31/2017

## Solar Geometry – ORS Boresight Concerns



• Pointing to NEG\_Y to Saturn (center) would lead to a CMT violation between ~2017-142T08:59 and ~2017-143T21:59.

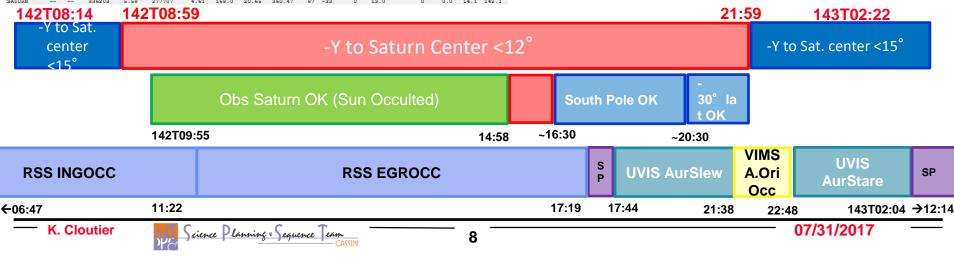
Saturn 275 Legacy

• Minimum NEG\_Y to Sun angle is ~5.09° from 2017-142T13:00-13:10.

• Pointing at the south pole after ~142T16:30 then at -30deg lat at ~20:30 brings one out of the 12° cone, but not the 15° cone. A waiver will be required.

The sun is occulted by Saturn from 142T09:55 to 14:58

The RSS occultation observations take place from 142T02:22 to 143T17:19. During this period, the spacecraft is Earth-pointed.



# Periapse Quicklook

#### Saturn 275 Legacy

### Rev 275

SP_275EA_C34BWGRSS141_PRIME	C, M, R
SP_275EA_M34BWGRSS141_PRIME	M, R
RSS_275RI_PERIOCC001_PRIME	M, R
Periapse R = 1.043 Rs, lat	
SP_275EA_G70METRSS142_PRIME	C, M, R
RSS_275RI_INGOCC001_PRIME	M, R
RSS_275RI_EGROCC001_PRIME	M, R

### SP\_275SA\_WAYPTTURN142\_PRIME

NEW WAYPOINT	
UVIS_275SA_AURSLEW001_PRIME	
VIMS_275SA_ALPORIOCC002_PRIME	
UVIS_275SA_AURNSTARE001_PRIME	1
SP_275EA_DLTURN143_PRIME	
NEW WAYPOINT	
SP_275EA_YGAP143_PRIME	E
SP 275EA G70METSEO143 PRIME	C

The Radio Science Subsystem took advantage of one of the best opportunities in the Cassini Mission to conduct radio occultations of Saturn's ring system and to run a gravity experiment to characterize Saturn's gravitational field with unprecedented detail.

RSS determines Saturn's gravity by very precisely tracking the orbit of Cassini relative to the Earth as the spacecraft plunges at about 30 km/s into the deepest recesses of the planet's gravity field, just skimming the atmosphere. RSS searches for deviations of gravity from spherical symmetry. While passing close to the planet, Cassini also feels the gravitational pull from the rings (the B-ring in particular), whose mass can therefore be determined very accurately, aiding in determining the age of the ring system.

During ring plane crossing, CDA measured large particles close to the ring plane, detecting the flux and composition of large grains. CDA attempted to measure enough mass spectra to derive the particle composition. The compositional measurement of these grains is related to the degree of pollution of the icy particles and thus the age of Saturn's main ring system.

Almost immediately after the S/C crossed the ring plane, RSS captured a near-peripase occultation observing the rings from a distance < ~1 Saturnian radius staring. These periapse occultations were short in duration (< 30 minutes) but cover the full ring system. As the spacecraft headed out towards apoapse, RSS observed a much slower set of ingress and egress occultations.

Periapse day ended with UVIS auroral observations and a VIMS observation of the occultation of the star alpha Orionis, better known as Betelgeuse, by Saturn's atmosphere.

# Daily Science Highlights (1 of 3)

Saturn 275 Legacy

**DOY 138 (18 May 2017):** Saturn\_275 was a ~5 day periapse segment. Science started with an ISS observation of Saturn's lit limb, working with VIMS and UVIS to study the composition of the high atmosphere. VIMS then began a 10.5h global map of the planet, including 7 2x4 mosaics pole-to-pole and a 2x3 mosaic covering the northern hemisphere and a bit of the southern hemisphere.

**DOY 139 (19 May 2017):** VIMS finished its global map. After Cassini downlinked data to Earth, VIMS took charge of spacecraft pointing again to observe the occultation of the star Alpha Canis Majoris, better known as Sirius, by Saturn's atmosphere. This occultation provides a better understanding of Saturn's upper atmosphere. CIRS then began an 11h temperature mapping observation in the mid-IR (MIRTMAP) of the northern hemisphere to determine upper troposphere and tropopause temperatures over multiple latitudes. CIRS observed the Central Meridian Longitude as Saturn rotated for 1.5-2 hrs, then moved to another latitude and repeated. This is repeated for 6 or so latitudes. CIRS could average over longitudes to yield spectra to retrieve temperature and compositions at these different latitudes.

**DOY 140 (20 May 2017):** Cassini downlinked data to Earth. CIRS performed another temperature mapping observation in the mid-IR (MIRMAP), this time only sitting at one latitude on the Central Meridian Longitude as Saturn rotated for 12hr. This obtained upper troposphere and tropopause temperatures at all longitudes at this specific latitude. CIRS used this data to look for waves.

**DOY 141 (21 May 2017):** VIMS led a 5h observation, with CIRS, UVIS and ISS riding, creating a north hemisphere map centered at 35deg N Lat. Following the VIMS mapping observation, the high-gain antenna pointed towards the Earth during Cassini's **fifth proximal periapse passage**. Multiple DSN and ESA antennae monitored Cassini's signal. The Radio Science Subsystem took advantage of **one of the best opportunities** of the Cassini Mission to conduct radio occultations of Saturn's ring system and to run a gravity experiment to characterize Saturn's gravitational field with **unprecedented** detail.

Radio Science began the gravity experiment (**the 3<sup>rd</sup> of 6 during the Grand Finale**) during periapse to determine Saturn's gravity field and infer constraints on its internal structure, helping to answer some of the key questions about what is inside Saturn, how the planet is layered, what it's temperature profile is, and how deep the winds are. RSS determines Saturn's gravity by very precisely tracking the orbit of Cassini relative to the Earth as the spacecraft plunges at about 30 km/s into the deepest recesses of the planet's gravity field, just skimming the atmosphere. RSS searches for deviations of gravity from spherical symmetry. These deviations reveal how density varies with depth and the depth to which the strong winds seen at the surface extend. While passing close to the planet, Cassini also feels the gravitational pull from the rings (the B-ring in particular), therefore allowing an accurate determination of their mass. The mass bears special relevance because it is a strong indicator of the age of the ring system.

# Daily Science Highlights (2 of 3)

Saturn 275 Legacy

**DOY 141 (21 May 2017) continued:** The orbit of Cassini could be inferred from radio tracking by the antennas of the DSN and the ESA network, which provided measurements of the spacecraft radial velocity as accurate as 0.01 mm/s after 60 s of averaging. This was about three billion times smaller than the spacecraft velocity. Cassini was tracked continuously for 24 hours around the pericenter during six of the 22 Grand Finale orbits. The favorable orbital geometry and the proximity to the planet allowed Cassini to measure surface gravity accelerations as small as 0.1 mGal (or 10 million times smaller than the acceleration of gravity on the Earth).

As Cassini flew through periapse, CDA (Cosmic Dust Analyzer) gathered it's own unique data. In this particular orbit, CDA's primary science targets were large ring plane particles (>50nm). Smaller particles can leave the ring plane and be found at higher latitudes while larger particles (big population) are grains with lower charge-to-mass ratio and they therefore stay closer to the ring plane. These particles are primarily also debris particles from the main ring moving inwards. CDA detected the flux and composition of the large grains during an extremely short time window during ring plane crossing, making such measurements challenging. CDA attempted to measure enough mass spectra to derive the particle composition. The compositional measurement of these grains is related to the degree of pollution of the icy particles and thus the age of Saturn's main ring system.

**DOY 142 (22 May 2017):** RSS and CDA continued their observations. RSS then began to conduct radio occultations of Saturn's ring system. Almost immediately after the S/C crossed the ring plane, RSS captured a near-periapse occultation by observing the rings from a distance  $< \sim 1$  Saturnian radii. These never-before-attempted occultations were short in duration (< 30 min) but cover the full ring system. High resolution of both the scattered and direct signals was expected because of the smaller HGA footprint and the smaller Fresnel scale of diffraction. As the spacecraft headed out towards apoapse, RSS observed a much slower set of ingress and egress occultations.

Uniquely, the campaign captured the rings when they were close to their maximum opening angle  $(B\sim26-27^{\circ})$  as seen from the Earth, possible only close to the 2017 epoch of the proximal orbits. The large B-angle allowed maximum possible radio-signal penetration of optically thick features of the B Ring and its 4 regions of distinct morphology, where most of the ring mass resides. The same is true for regions of optical depth enhancements within the many density and bending waves known to populate the A Ring and some in the B Ring, allowing reliable profiling not only of wave frequencies but also of wave amplitudes, crucial for characterization of wave damping and hence ring viscosity, as well as standard inference of rings surface mass density, particularly of the massive B-Ring. The deep penetration is also crucial for reliable profiling of confined and optically thick ringlets across the ring system, in particular the plateau regions of the C Ring where puzzling behavior has been reported. The use of three coherent radio frequencies during these observations also help constrain the physical properties of the rings' structures. The collective RSS Proximal occultations "campaign" was unprecedented in the Cassini Mission.

# Science Highlights Saturn 275

Saturn 275 Legacy

**DOY 142 (22 May 2017) continued:** UVIS then took the lead for auroral imaging, repeatedly slewing across the southern polar auroral zone, for 4h. VIMS then observed the occultation of the star alpha Orionis, better known as Betelgeuse, by Saturn's atmosphere. This occultation provides a better understanding of Saturn's upper atmosphere.

**DOY 143 (23 May 2017):** UVIS continued to observe the aurora by staring at the south polar auroral zone for 3h. Saturn\_275 ended with a downlink of all data to Earth via the 70M antenna in Goldstone, California.

# **Segment Integration Planning**

Saturn 275 Legacy

Gap	Start	End	Duration	Phase angle (range)	Rs range	Sub-S/C Lat.	Snapshot (mid-gap)
1	2017-138T20:01:00 Suggested obs	2017-139T08:11:00 ervations: ISS L	000T12:10:00	146.1 to 142.8 N Hem Map	21.1 to 20.9	5 to 8	The add States the constant of the second states and the second st
2	2016-139T21:00:00 Suggested obs	2017-140T08:11:00 ervations: CIRS	000T11:11:00 Map	139.2 to 135.5	19.9 to 18.3	11 to 14	Rev of Alline Lines Action All finds there action Al

## **Beginning of Integration:**

DATA VOLUME SUMMARY --- TRANSFER FRAME OVERHEAD INCLUDED (80 BITS PER 8800-BIT FRAME)

										,										1
							OBS	ERVATI	ON_PERI	IOD		l I			I	DOWNLIN	K_PASS			
								P4			P5	-    R	ECORDE	2D			PLAYE	ACK		   
				i							i	-i		i-						i
DOWNLINK PASS NAME	Sta doy	hh:mm	_	d       hh:mm	(Mb)	(Mb)	(Mb)	(Mb)	(Mb)	(Mb)	OPNAV   (Mb)	(M	b) (M	ſb)j	(Mb)	(Mb)	(MARGN (Mb)	(Mb)	(%)	(Mb)
SP 275EA C34BWGSEQ139 PRIME	139	10.21	130	10.21	0	179	63	242	3322	3080	0	10	0 5	. 9	404	904	409	3218	385	0
SP_275EA_C70METSEQ140_PRIME	140	10:21	140	19:21	0	436	63	499	3322	2823	0	19	9 5	53	752	3855	3103	2808	37%	0
SP_275EA_C34BWGRSS141_PRIME	141	15:14	141	20:59	0	1501	84	1585	3322	1737	0	34	8 3	34	1966	500	-1467	-295	-7%	1466
SP_275EA_M34BWGRSS141_PRIME	141	20:59	142	02:22	1466	0	0	1466	3322	1856	0	47	1 3	32	1970	376	-1594	-295	-8%	
SP_275EA_G34BWGRSS142_PRIME	142	04:29	142	06:47	1594	507	9	2110	3322	1212	0	21	.2 1	.4	2335	160	-2175	-295	-9%	2175
SP_275EA_C70METSEQ140_PRIME SP_275EA_C34BWGRSS141_PRIME SP_275EA_M34BWGRSS141_PRIME SP_275EA_G34BWGRSS142_PRIME SP_275EA_G70METSEQ143_PRIME	143	03:59	143	12:14	2175	1353	90	3618	3322	-295	0	31	.9 4	19	3690	2766	-924	0	0%	924
DATA VOLUME REPORT TRANSFER																				
Sta						CIRS	INMS		MAG				UVIS		5 PROBE		TOTAL	-		
Event doy	hh:mm	doy ł	nh:mm	(Mb)	(Mb)	(Mb)	(Mb)		(Mb)		(Mb)				(Mb)		(Mb)	_		
												70.7	0.0	0.0	0.0	62.7	239.7			
OBSERVATION_NOR 138 SP_275EA_C34BWGSEQ139_PRIME 139	10:21	139 1	19:21	0.0	17.0	86.4	3.2	0.0	16.0	27.5	0.0	42.4	4.9	0.0	0.0	0.0	197.5			
DAILY TOTAL SCIENCE 138	19:21	139 1	19:21	0.0	45.3	86.4	8.6	0.0	42.7	73.4	0.0 1	113.2	4.9	0.0	0.0	62.7				
OBSERVATION NOR 139	19:21	140 1	10:21	0.0	28.3	21.6	5.4	38.5	26.7	45.9	0.0	70.7	134.8	60.0	0.0	62.7	494.6			
SP 275EA C70METSEQ140 PRIME 140	10:21	140 1	19:21	0.0	17.0	86.4	3.2	0.0	16.0		0.0		4.9				197.5			
DAILY TOTAL SCIENCE 139	19:21	140 1	19:21	0.0	45.3	108.0	8.6	38.5	42.7	73.4	0.0 1	113.2	139.7	60.0	0.0	62.7				
											_									
OBSERVATION_NOR 140 SP_275EA_C34BWGRSS141_PRIME 141 SP_275EA_M34BWGRSS141_PRIME 141	19:21	141 1	15:14	0.0	37.5	122.8	7.2	50.0	35.4	60.8	0.0			440.0			1570.1			
SP_275EA_C34BWGRSS141_PRIME 141	15:14	141 2	20:59	0.0	21.7	51.3	2.1	0.0	10.2	22.3			3.2				344.7			
SP_275EA_M34BWGRSS141_PRIME 141 DAILY TOTAL SCIENCE 140	20:59	142 (	02:22	0.0	28.2	174 1	2.6	0.0	32.0 77.6	23.5			3.0		0.0	0.0				
DAILI IOTAL SCIENCE 140	19:21	142 (	12:22	0.0	0/.4	1/4.1	11.0	50.0	//.0	100.7	0.0 12	203.4	67.9	440.0	0.0	03.1				
OBSERVATION_NOR 142 SP_275EA_G34BWGRSS142_PRIME 142															0.0		511.2			
DAILY TOTAL SCIENCE 142	02:22	142 (	06:47	0.0	41.6	14.0	11.0	0.0	31.4	23.1	0.0				0.0		205.0			
				0.0		11.0	11.0	0.0	01.1	2012	0.0		1.0	0.0		0.0				
OBSERVATION NOR 142	06.47	143 (	13.50	0.0	55 9	0.0	7 6	32 5	44 E	73.0	0.0	862 4	144 9	120 0	0.0	88 6	1429.7			
SP_275EA_G70METSEQ143_PRIME_143	03:59	143 1	12:14	0.0	15.6	78.3	3.0	0.0	14.7	25.2					0.0					
DAILY TOTAL SCIENCE 142	06:47	143 1	12:14	0.0	71.5	78.3	10.6	32.5	59.3	98.3					0.0					
																		-		
			~	APS C	DA	CIRS	INMS	ISS	MAG	MIMI	יחגם ד	AR R	DWS	UVIS	VIMS	PROB	r.			
					(Mb)	(Mb)	(Mb)	(Mb)				нк к b) (		(Mb)	(Mb)	(Mb)		1/004	7	
					-													1/201	1	
TOTAL RECORDED (OPNAV data not in	ncluded	1)		0.0 29	1.1 4	160.8	50.7	121.0	253.7	374.9	9 0.0	0 313	6.8 3	363.3	620.0	0.0				
																		_		

# **Waypoint Selection**

Saturn 275 Legacy

## RBOT – Friendly (Primary is NEG\_Y to Saturn Center)

OBSERVATION PERIOD	START	END	POS_X	NEG_X	POS_Z	NEG_Z
SP_274NA_OBSERV138_NA	2017-138T19:21:00	2017-139T10:21:00		182.5/ 32.8	182.5/ 32.8	
SP_275NA_OBSERV139_NA	2017-139T19:21:00	2017-140T10:21:00		182.5/ 32.8	182.5/ 32.8	
SP_275NA_OBSERV141_NA	2017-140T19:21:00	2017-141T15:14:00		182.5/ 32.8	182.5/ 32.8	
SP_275NA_OBSERV542_NA	2017-142T03:09:00	2017-142T03:44:00				
SP_275NA_OBSERV142_NA	2017-142T08:14:00	2017-143T03:59:00				
SP_275NA_OBSERV143_NA	2017-143T12:14:00	2017-144T20:44:00		181.4/ 32.8	181.4/ 32.8	

## Standard (Primary is NEG\_Y to Saturn Center)

START	END	POS_X_2_NSP	POS_X_2_NEP	NEG_X_2_NSP	NEG_X_2_NEP	POS_Z_2_NSP	POS_Z_2_NEP	NEG_Z_2_NSP	NEG_Z_2_NEP	NEG_X_2_SUN	NEG_Z_2_EARTH
2017-138T19:21:00	2017-139T10:21:00	**BAD**	**BAD**	ОК	ОК	ОК	ОК	**BAD**	**BAD**	ОК	**BAD**
2017-139T19:21:00	2017-140T10:21:00	**BAD**	**BAD**	ОК	ОК	ОК	ОК	**BAD**	**BAD**	ОК	**BAD**
2017-140T19:21:00	2017-141T15:14:00	**BAD**	**BAD**	ОК	ОК	ОК	ОК	**BAD**	**BAD**	ОК	**BAD**
2017-142T03:09:00	2017-142T03:44:00	**BAD**	**BAD**	**BAD**	**BAD**	**BAD**	**BAD**	**BAD**	**BAD**	**BAD**	**BAD**
2017-142T08:14:00	2017-143T03:59:00	**BAD**	**BAD**	**BAD**	**BAD**	**BAD**	**BAD**	**BAD**	**BAD**	**BAD**	**BAD**
2017-143T12:14:00	2017-144T20:44:00	**BAD**	**BAD**	ОК	ОК	ОК	ОК	**BAD**	**BAD**	ОК	**BAD**
	2017-138T19:21:00 2017-139T19:21:00 2017-140T19:21:00 2017-142T03:09:00 2017-142T08:14:00	2017-138T19:21:00         2017-139T10:21:00           2017-139T19:21:00         2017-140T10:21:00           2017-140T19:21:00         2017-141T15:14:00           2017-142T03:09:00         2017-142T03:44:00           2017-142T08:14:00         2017-143T03:59:00	2017-138T19:21:00         2017-139T10:21:00         ***BAD**           2017-139T19:21:00         2017-140T10:21:00         ***BAD**           2017-140T19:21:00         2017-141T15:14:00         **BAD**           2017-142T03:09:00         2017-142T03:44:00         **BAD**           2017-142T08:14:00         2017-143T03:59:00         **BAD**	2017-138T19:21:00         2017-139T10:21:00         **BAD**         **BAD**           2017-139T19:21:00         2017-140T10:21:00         **BAD**         **BAD**           2017-140T19:21:00         2017-141T15:14:00         **BAD**         **BAD**           2017-142T03:09:00         2017-142T03:44:00         **BAD**         **BAD**           2017-142T08:14:00         2017-143T03:59:00         **BAD**         **BAD**	2017-138T19:21:00         2017-139T10:21:00         **BAD**         **BAD**         OK           2017-139T19:21:00         2017-140T10:21:00         **BAD**         **BAD**         OK           2017-140T19:21:00         2017-141T15:14:00         **BAD**         **BAD**         OK           2017-142T03:09:00         2017-142T03:44:00         **BAD**         **BAD**         **BAD**           2017-142T08:14:00         2017-143T03:59:00         **BAD**         **BAD**         **BAD**	2017-138T19:21:00         2017-139T10:21:00         **BAD**         **BAD**         OK         OK           2017-139T19:21:00         2017-140T10:21:00         **BAD**         **BAD**         OK         OK           2017-139T19:21:00         2017-140T10:21:00         **BAD**         **BAD**         OK         OK           2017-140T19:21:00         2017-141T15:14:00         **BAD**         **BAD**         OK         OK           2017-142T03:09:00         2017-142T03:44:00         **BAD**         **BAD**         **BAD**         **BAD**           2017-142T08:14:00         2017-143T03:59:00         **BAD**         **BAD**         **BAD**         **BAD**	2017-138T19:21:00         2017-139T10:21:00         **BAD**         **BAD**         OK         OK         OK           2017-139T19:21:00         2017-140T10:21:00         **BAD**         **BAD**         OK         OK         OK           2017-139T19:21:00         2017-140T10:21:00         **BAD**         **BAD**         OK         OK         OK           2017-140T19:21:00         2017-141T15:14:00         **BAD**         **BAD**         OK         OK         OK           2017-142T03:09:00         2017-142T03:44:00         **BAD**         **BAD**         **BAD**         **BAD**         **BAD**           2017-142T08:14:00         2017-143T03:59:00         **BAD**         **BAD**         **BAD**         **BAD**         **BAD**	2017-138T19:21:00         2017-139T10:21:00         **BAD**         **BAD**         OK         OK         OK         OK           2017-139T19:21:00         2017-140T10:21:00         **BAD**         **BAD**         OK         OK         OK         OK         OK           2017-139T19:21:00         2017-140T10:21:00         **BAD**         **BAD**         OK         OK <td>2017-138T19:21:00         2017-139T10:21:00         **BAD**         OK         OK         OK         OK         OK         OK         Mail         **BAD**           2017-139T19:21:00         2017-140T10:21:00         **BAD**         **BAD**         OK         OK         OK         OK         OK         **BAD**           2017-139T19:21:00         2017-140T10:21:00         **BAD**         **BAD**         OK         OK         OK         OK         **BAD**           2017-140T19:21:00         2017-141T15:14:00         **BAD**         **BAD**         OK         OK         OK         OK         **BAD**           2017-142T03:09:00         2017-142T03:44:00         **BAD**         **BAD**</td> <td>2017-138T19:21:00       2017-139T10:21:00       **BAD**       OK       OK       OK       OK       OK       <thk< td=""><td>2017-138T19:21:00       **BAD**       **BAD**       OK       OK</td></thk<></td>	2017-138T19:21:00         2017-139T10:21:00         **BAD**         OK         OK         OK         OK         OK         OK         Mail         **BAD**           2017-139T19:21:00         2017-140T10:21:00         **BAD**         **BAD**         OK         OK         OK         OK         OK         **BAD**           2017-139T19:21:00         2017-140T10:21:00         **BAD**         **BAD**         OK         OK         OK         OK         **BAD**           2017-140T19:21:00         2017-141T15:14:00         **BAD**         **BAD**         OK         OK         OK         OK         **BAD**           2017-142T03:09:00         2017-142T03:44:00         **BAD**         **BAD**	2017-138T19:21:00       2017-139T10:21:00       **BAD**       OK       OK       OK       OK       OK       K <thk< td=""><td>2017-138T19:21:00       **BAD**       **BAD**       OK       OK</td></thk<>	2017-138T19:21:00       **BAD**       **BAD**       OK       OK

## Downlinks

DOWNLINK	START	END	POS_X_2_NSP	POS_X_2_NEP	NEG_X_2_NSP	NEG_X_2_NEP	POS_Y_2_NSP	POS_Y_2_NEP	NEG_Y_2_NSP	NEG_Y_2_NEP	ROLL_FLAG
SP_275EA_C34BWGSEQ139_PRIME	2017-139T10:21:00	2017-139T19:21:00	ОК	ОК							
SP_275EA_C70METSEQ140_PRIME	2017-140T10:21:00	2017-140T19:21:00	ОК	ОК	ОК	OK	ОК	ОК	OK	OK	ОК
SP_275EA_C34BWGRSS141_PRIME	2017-141T15:14:00	2017-141T20:59:00	ОК	ОК	**BAD**	**BAD**	ОК	ОК	OK	OK	0
SP_275EA_M34BWGRSS141_PRIME	2017-141T20:59:00	2017-142T03:09:00	**BAD**	0							
SP_275EA_M34BWGRSS541_PRIME	2017-142T03:44:00	2017-142T04:29:00	**BAD**	**BAD**	ОК	ОК	**BAD**	**BAD**	**BAD**	ОК	0
SP_275EA_G34BWGRSS142_PRIME	2017-142T04:29:00	2017-142T08:14:00	**BAD**	**BAD**	ОК	ОК	**BAD**	**BAD**	OK	ОК	37
SP_275EA_G70METSEQ143_PRIME	2017-143T03:59:00	2017-143T12:14:00	OK	OK	ОК	ОК	ОК	ОК	OK	ОК	ОК
						-					

\* NEG\_Y to Saturn not safe from 2017-142T08:14 to 143T02:22 (ORS to Sun < 15 deg.).

- Minimum ORS to SUN angle is appx. 5.09 deg (CIRS Operational FR Zone).

Waypoints during this time are:

XBAND to Earth, NEG\_X to SSP from 141T13:44-142T17:44

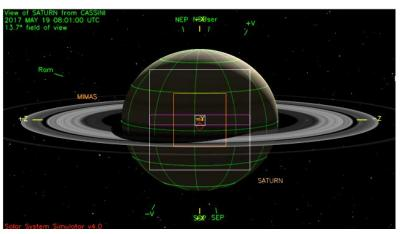
ISS\_NAC to Saturn (-10,-8,0), NEG\_Z to NSP from 142T17:44-143T02:29

K. Cloutier

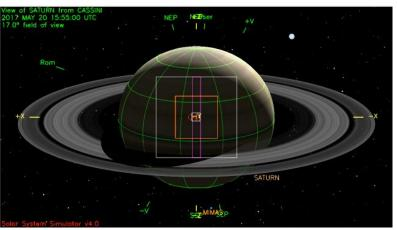
# **Waypoints Chosen**

#### Saturn 275 Legacy

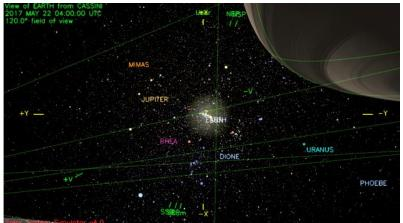
Waypoint 1 (2017-138T20:01 – 139T19:55): NAC to Saturn, NEG\_X to NSP



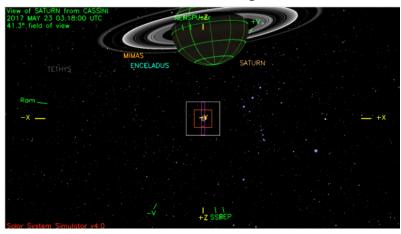
Waypoint 2 (2017-139T19:55 – 141T13:57): NAC to Saturn, POS\_Z to NSP



Waypoint 3 (2017-141T13:57 – 142T17:44): XBAND to Earth, POS\_X to 230.3/63.6 (Waypoint chosen for Radio Science occultations)



Waypoint 4 (2017-142T17:44 – 143T12:54): NAC to Saturn (-10,-8,0 deg offset), NEG\_Z to NSP



K. Cloutier

# Notes 1/3

#### Pointing:

- YGAP141 duration shortened to 1hr17 duration. Two-part turn preceding RSS gravity science required, total duration of 53m turning. Shortened YGAP duration approval provided by SCO via email (Kirby, Burke, Burk 7/21)
  - If more bias time required, SCO suggested possible option to speed up the downlink turns
- VIMS\_275SA\_ALPCMAOCC001\_PIE was shortened by 5 minutes. This time was given to the preceding waypoint turn.
  - VIMS provided approval via email (Phil Nicholson 7/18)
  - CIRS and VIMS temperature/ boresight violations:
  - CIRS Max Temp = 83.37K (∆T = 8.77K) @ 142T04:26 SCET
    - CIRS provided approval via email (Paul Romani, Rich Achterberg 9/29)
    - Consumable FR Waiver will be required (See SPLAT item)
  - VIMS Max Temp = 66.38K (∆T = 6.72K) @ 142T05:29 SCET
    - VIMS provided approval via email (Ed Audi 8/18)
    - Consumable FR Waiver will be required (See SPLAT item)
  - CIRS Boresight to Sun < 15° during DOY 142 (During UVIS AURSLEW)
    - The CIRS Boresight is within 15° from Edge of Sun within 16 hours of CIRS Science (DSCAL)
    - CIRS provided approval via email (Paul Romani, Rich Achterberg 9/29)
    - Operational FR Waiver will be required (see SPLAT item)
  - KPT complaints (from Dave Bates):
    - 2017-142T03:19 RSS\_275RI\_PERIOCC001 CIRS Rise above 5 deg
    - 2017-142T03:14 RSS\_275RI\_PERIOCC001 VIMS Rise above 2 deg
- Periapse Jumpstart of Merged PDT & AACS analysis for teams early PDT deliveries during 2017-140T08:11 143T12:14 (See SPLAT item)
- Resource checker:
  - No resource checker errors
- Hydrazine:
  - N/A

## Notes 2/3

DSN:

No OTMs

• Level 3 requests: Saturn Gravity and Rings Occultations Experiments: passes on DOY 141-142 (except ESA tracks) Stations: DSS-35 (DOY 141), DSS-55, DSS-63, DSS-25, DSS-14, DSS-43, DSS-35 (DOY 142)

SP_275NA_C34BWGRSS141_SP	17 139	1005	1135	2040	2055	DSS-35	CAS	TP RSS OCCORT MC	N750	1A1
SP 275NA M34BWGRSS141 SP						DSS-25 DSS-43		RSS OCCORT MC TKG PASS	N748 N003	1A1 1A1
SP_275NA_M70METRSS142_SP	17 141	1205	1335	2220	2235	DSS-35	CAS	TP RSS GRAV/OCC	N750	1A1
SP 275NA G34BWGRSS142 SP						DSS-74 DSS-55		RSS GRAV/OCC TP RSS GRAV/OCC	0142 N750	1A1 1A1
	17 141	2305	2350	1000	1015	DSS-84	CAS	RSS GRAV/OCC	0142	1A1
SP_275NA_G70METRSS142_SP						DSS-63 DSS-25		RSS GRAV/OCC RSS GRAV/OCC	1645 N748	1A1 1A1
SP_275NA_C70METRSS142_SP						DSS-14		TP RSS GRAV/OCC	1645	1A1
SP_275NA_C34BWGRSS142_SP						DSS-43 DSS-35		RSS GRAV/OCC RSS GRAV/OCC	1645 N750	1A1 1A1
	17 143	0415	0515	1330	1345	DSS-14	CAS	TKG PASS	N003	1A1

- ap\_downlink report check warnings:
  - •Ignore 4 warnings about ESA codes and precal times:
    - Per Aseel Anabtawi, "was told by ESA recently that their standard pre-cal is 45 minutes not 1 hour, so we can change the pre-cal for these two tracks to 2700 seconds"
  - •"RSS pass SP\_275NA\_M34BWGRSS141\_SP overlaps start of DSS-55 weekly maintenance by 10 minute(s); move earlier to resolve"
    - Per Aseel Anabtawi: "The Madrid/Goldstone overlap is at low elevation angles. We'd like to keep DSS-55 as long as possible, so please keep EOT as is." (L3 support) Work during DSN negotiations.
  - •Ignore "SP\_275EA\_G70METSEQ143\_PRIME is a SEQ upload pass and should be at least 9 hours in duration"
    - Pass duration is 8hr15. Due to the viewperiod, this is the longest the pass can be.
- Data Volume:
  - SP\_275EA\_G70METRSS142\_PRIME was upgraded because RSS is requesting both 34M and 70M at this time anyway

## Notes 3/3

### Special Activities:

- RSS OCCORT from 2017-139T10:21:00 19:21:00 SCET
  - RSS Operations Readiness Test (ORT), to demonstrate DSN and RSSG preparedness to support the Rev275 Saturn gravity and rings occultation on 2017/141-142.
  - DSS-35 and DSS-25 required to obtain X- and Ka-band downlink data
- RSS Gravity Science and Rings Occultations
  - RSS\_275SA\_GRAVITY001\_PIE 2017-141T15:14:27 2017-142T15:14:27 SCET
  - RSS\_275RI\_PERIOCC001\_PRIME 2017-142T02:22:00 2017-142T04:29:00 SCET
  - RSS\_275RI\_INGOCC001\_PRIME 2017-142T06:47:00 2017-142T11:22:00 SCET
  - RSS\_275RI\_EGROCC001\_PRIME 2017-142T11:22:00 2017-142T17:19:00 SCET
  - CDA collaborative on all, including Prime SP requests (C34BWGRSS141, M34BWGRSS141, G70BWGRSS142)
    - Secondary chosen for CDA: POS\_X to 230.3/63.6 (approved via email Georg Moragas-Klostermeyer 8/15)
    - SCR-118851 to replace 20° Z-offset, as desired by CDA, with equivalent RA/Dec secondary. Secondary defined by SP and held throughout RSS gravity and occultation period. Approved 10/04/2016.
- PIEs:
  - VIMS\_275SA\_ALPCMAOCC001\_PIE (139T19:55 SCET)
  - RSS\_275SA\_GRAVITY001\_PIE (141T15:14:27 SCET) \*not Prime
- Opmodes:
  - RSSKRWAF
    - Required for RSS OCCORT on DOY 139
    - Required for RSS\_275SA\_THERMAL001 and RSS\_275SA\_GRAVITY001 DOY 141/142
  - RSS3BRWAS required for RSS\_275RI\_THERMAL001 and RSS Peri/Ingress/Egress Occs on DOY 142

### SIP SP\_TURN PDT SASF Hand Edits required!

- Hand edit to SPturn SASF: Use RWA slow accels for SP\_275EA\_G70METRSS142\_PRIME (accel(x,y,z) = (0.005, 0.008, 0.012 mrad/s^2))
- Remind RSS to use RWA slow accels as well for the occultations (SPLAT Item # S99000082)

# Liens 1/2

### Sequence Liens (should all be SPLAT items):

- Target Motion Violations:
  - None
- CIRS heating violation **Consumable FR waiver** required during RSS Ring Occultations
  - CIRS Max Temp = 83.37K (∆T = 8.77K) @ 142T04:26 SCET
  - CIRS provided approval via email (Paul Romani, Rich Achterberg 9/29)
- VIMS heating violation **Consumable FR waiver** required during RSS Ring Occultations
  - VIMS Max Temp = 66.38K (∆T = 6.72K) @ 142T05:29 SCET
  - VIMS provided approval via email (Ed Audi 8/18)
- CIRS Boresight to Sun < 15° **Operational FR waiver** required on DOY 142 during UVIS\_275SA\_AURSLEW001\_PRIME
  - The CIRS Boresight is within 15° from Edge of Sun within 16 hours of CIRS Science (DSCAL)
  - Minimum NEG\_Y to Sun angle is ~13.8° @ ~142T18:03 SCET
  - CIRS provided approval via email (Paul Romani, Rich Achterberg 9/29)

# **Liens 2/2**

### Sequence Liens (should all be SPLAT items):

• The following science requests from 2017-140T08:11 – 143T12:14 in Saturn\_275 have been designed in PDT during integration. Teams identified shall deliver these designs as part of the Port 1 delivery; SIP leads to monitor.

CIRS\_275SA\_MIRMAP001\_PRIME

VIMS\_275SA\_NHEMMAP001\_PRIME

RSS\_275RI\_PERIOCC001\_PRIME

RSS\_275RI\_INGOCC001\_PRIME

RSS\_275RI\_EGROCC001\_PRIME

UVIS\_275SA\_AURSLEW001\_PRIME

VIMS\_275SA\_ALPORIOCC002\_PRIME

UVIS\_275SA\_AURNSTARE001\_PRIME

SIP Leads to check that the science requests from 2017-141T15:14 to 142T17:19 in Saturn 275 are the same as what has been approved in integration:

https://cassini.jpl.nasa.gov/tools/index.php?q=file\_exchange/dl/sip\_xxm/s99/integration/sasf/Saturn\_275\_160811.sasf

Saturn 275 Legacy

### AACS evaluation of Saturn\_275 Periapse Jumpstart by David Bates

I looked at Rev 275, and it looks great!

No RBOT changes needed.

KPT found two thermal violations.

2017-142T03:14 RSS\_275RI\_PERIOCC001 VIMS Rise above 2 deg
 2017-142T03:19 RSS\_275RI\_PERIOCC001 CIRS Rise above 5 deg