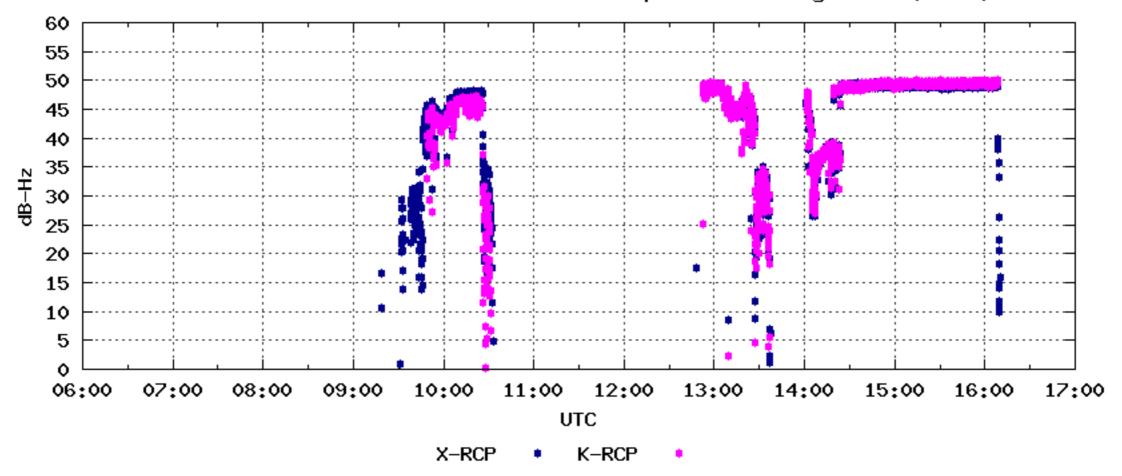
Spacecraft: Cassini

DSS: 55

Monitor File: S11SROC2005_141_0629_55_MON.ecsv APPLICABLE_START_TIME = 2005-141T06:29:35.831; APPLICABLE_STOP_TIME = 2005-141T16:16:31.578; 60 minutes omitted from beginning of file 5 minutes omitted from end of file

- 02. Carrier Power to Noise Spectral Density Ratio (Pc/No) and Residual Frequency
- 03. X-Band Measured Carrier Frequency, Predicted Carrier Frequency, and Residual Frequency
- 04. Ka-Band Measured Carrier Frequency, Predicted Carrier Frequency, and Residual Frequency
- 05. Carrier Power to Noise Spectral Density Ratio (Pc/No) and Carrier Power
- 06. Carrier Power to Noise Spectral Density Ratio (Pc/No) and System Noise Temperature
- 07. Carrier Loop Tracking Bandwidth
- 08. Azimuth & Elevation
- 09. Conscan Drive Status
- 10. Azimuth & Elevation Monopulse Corrections
- 11. Azimuth & Elevation Residuals
- 12. Elevation & Azimuth, Elevation & Azimuth Corrections, and Wind Speed and Direction
- 13. Index

2005/141 DSS-55 Carrier Power to Noise Spectral Density Ratio (Pc/No)

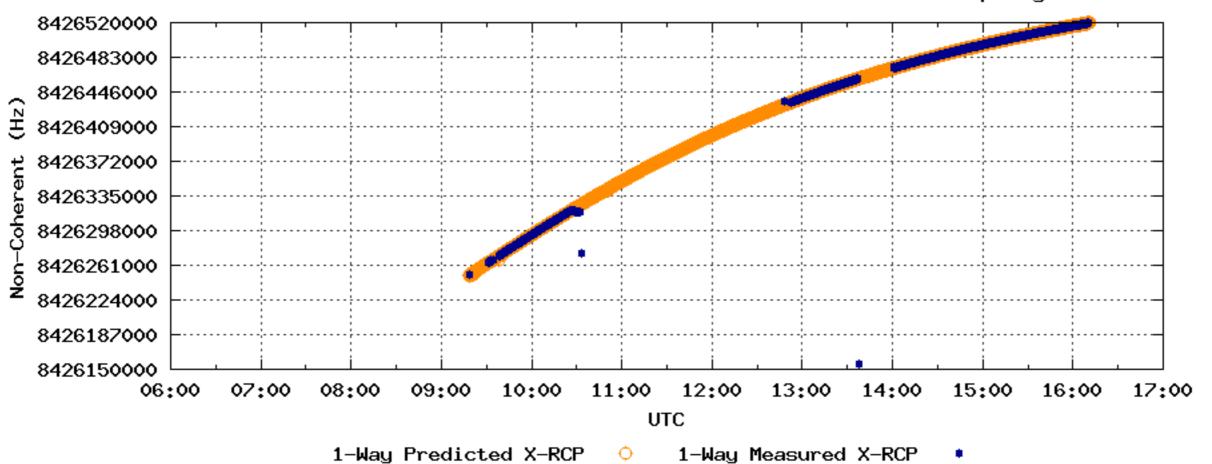


2005/141 DSS-55 Carrier Frequency Residual (Measured - Predicted) 4000 -1700 -7400 -13100 Non-Coherent -18800 -24500 -30200 -35900 -41600 -47300 -53000 06:00 07:00 08:00 09:00 10:00 11:00 12:00 13:00 14:00 15:00 16:00 17:00 UTC

1-Way K-RCP

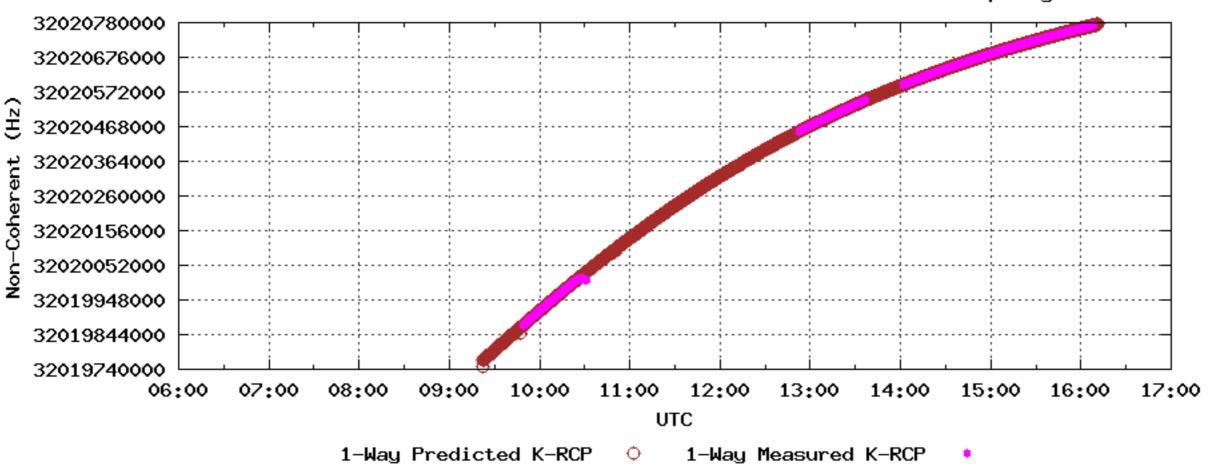
1-Way X-RCP

2005/141 DSS-55 X-Band Measured and Predicted Carrier Frequency



2005/141 DSS-55 X-Band Residual Frequency (Measured - Predicted) 3500 -2070 -7640 -13210 -18780 Non-Coherent -24350 -29920 -35490 -41060 -46630 -52200 07:00 08:00 09:00 11:00 12:00 06:00 10:00 13:00 14:00 15:00 16:00 17:00 UTC 1-Way X-RCP

2005/141 DSS-55 K-Band Measured and Predicted Carrier Frequency



200 -2160 -4520 E -6880 -11600 -13960 -13960 -18680 -18680 -21040 -23400

11:00

1-Way K-RCP

12:00

UTC

13:00

14:00

15:00

16:00

17:00

07:00

06:00

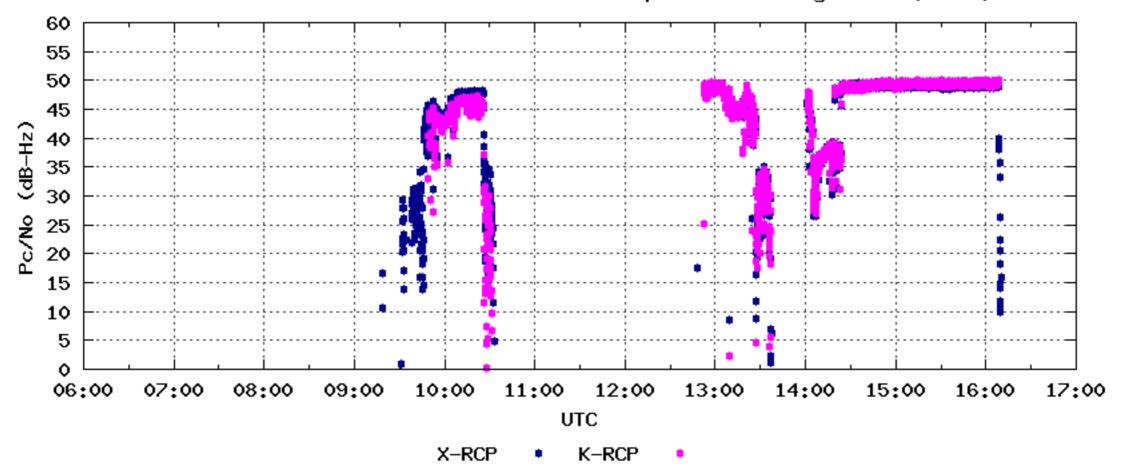
08:00

09:00

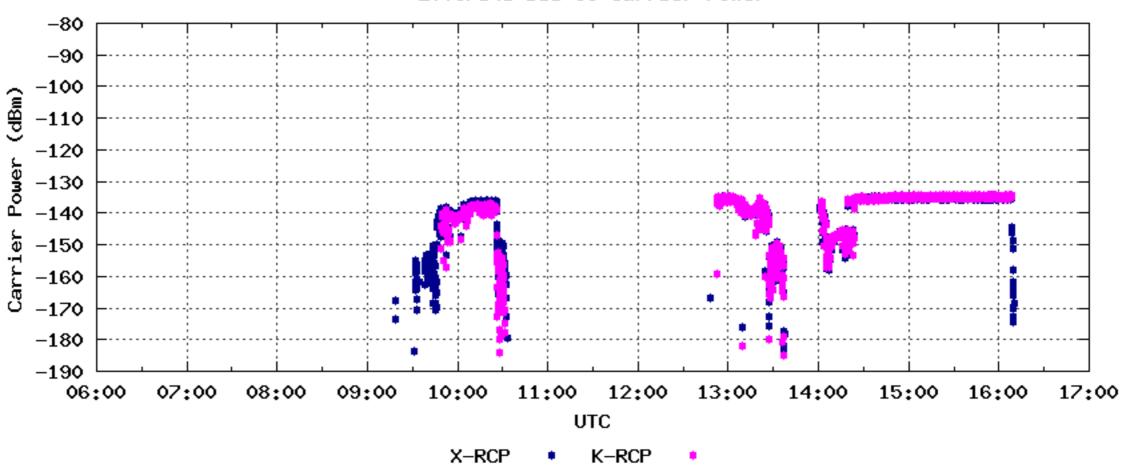
10:00

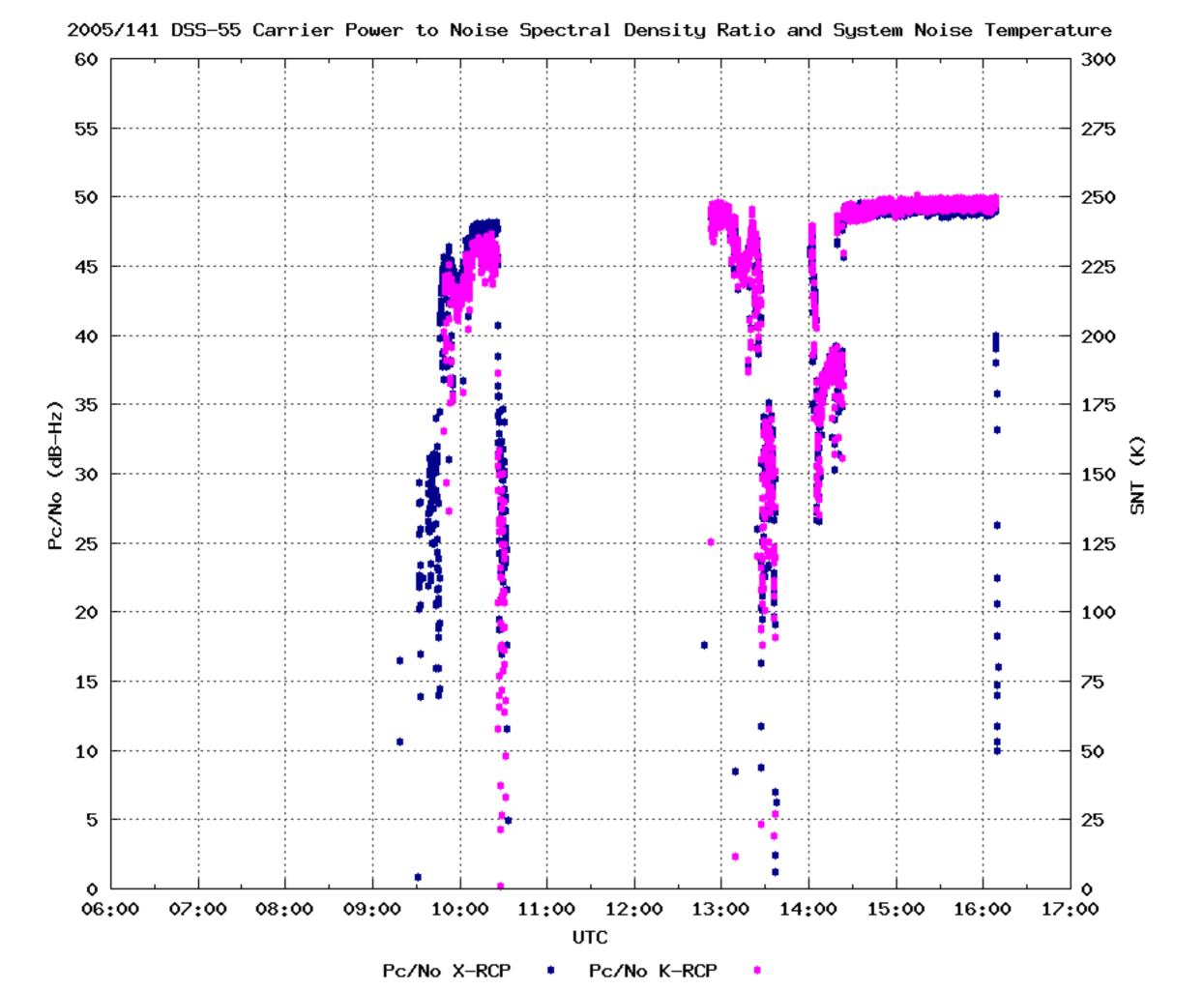
2005/141 DSS-55 K-Band Residual Frequency (Measured - Predicted)

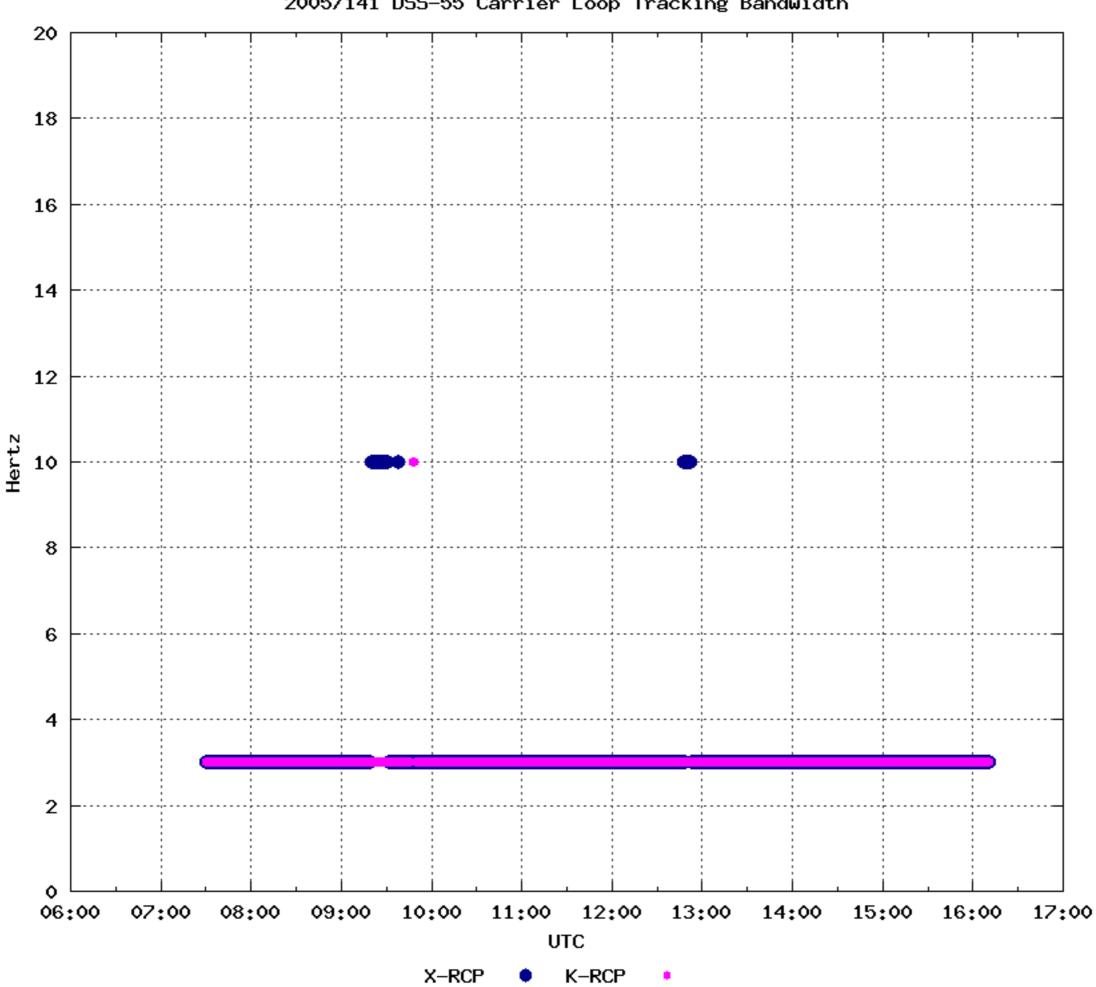
2005/141 DSS-55 Carrier Power to Noise Spectral Density Ratio (Pc/No)

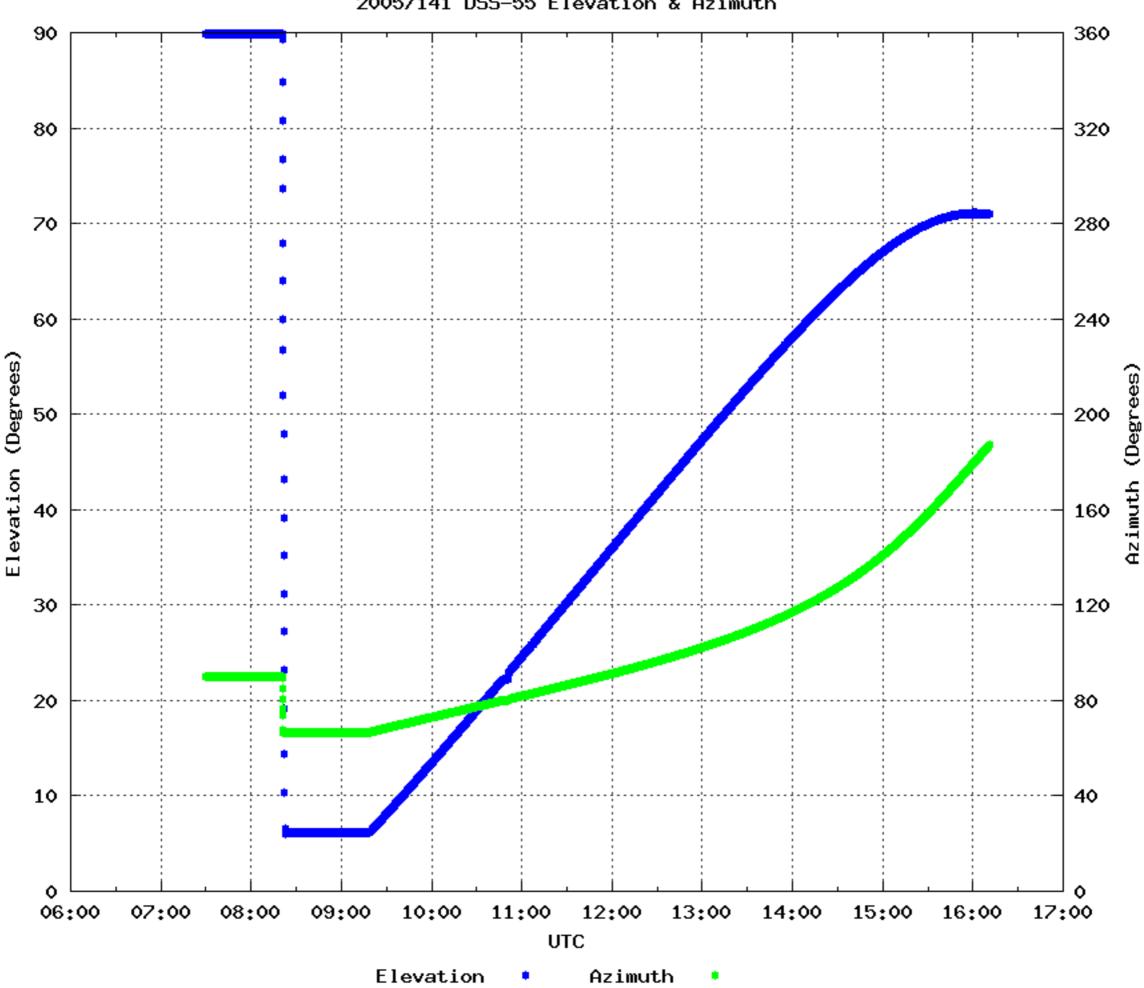


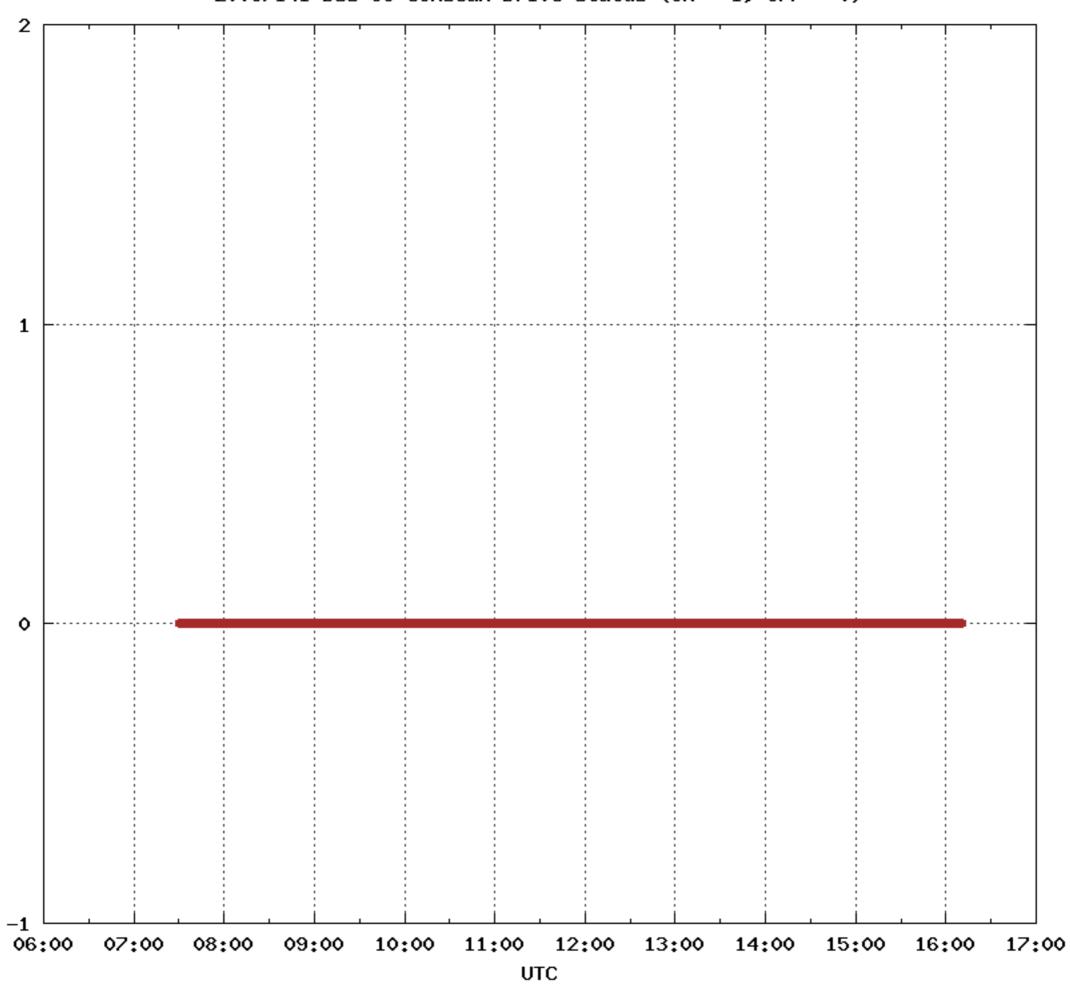
2005/141 DSS-55 Carrier Power

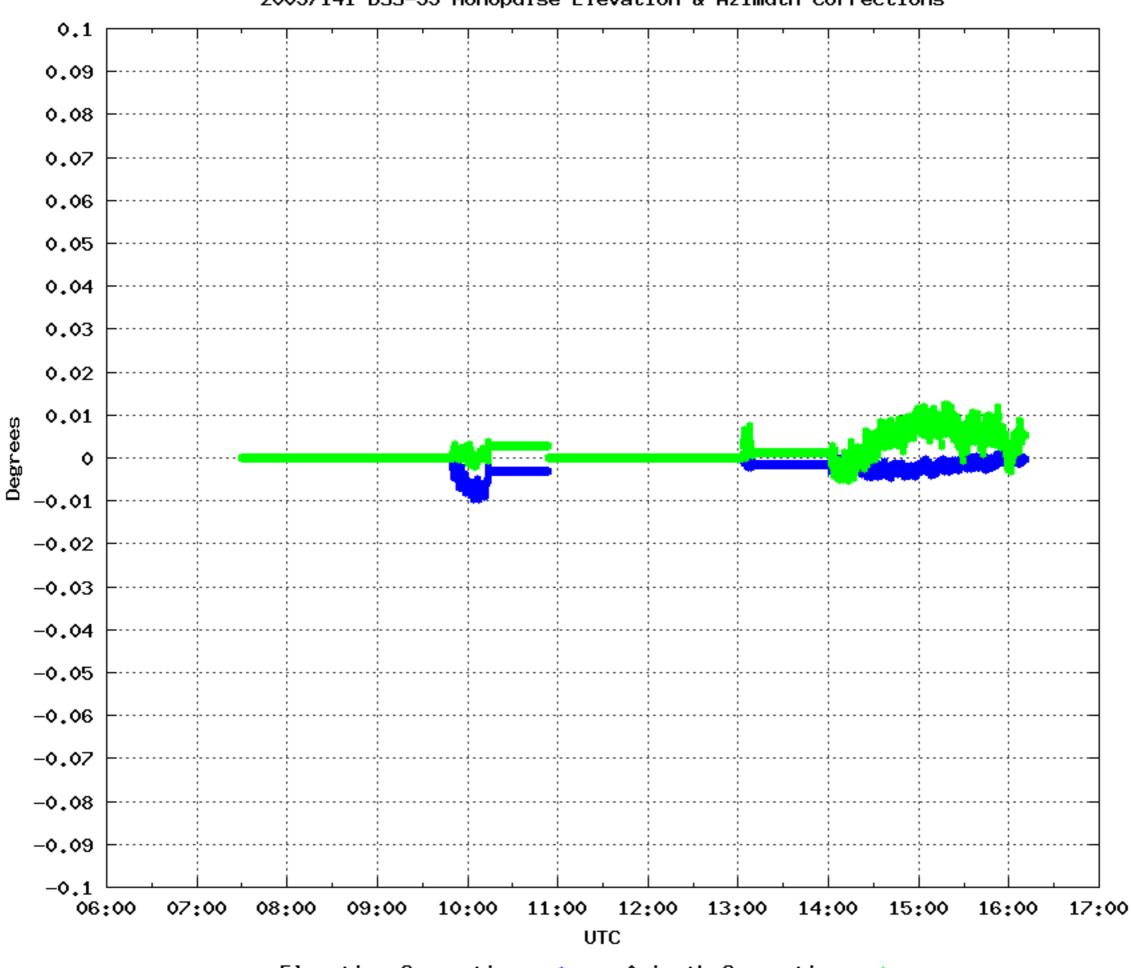


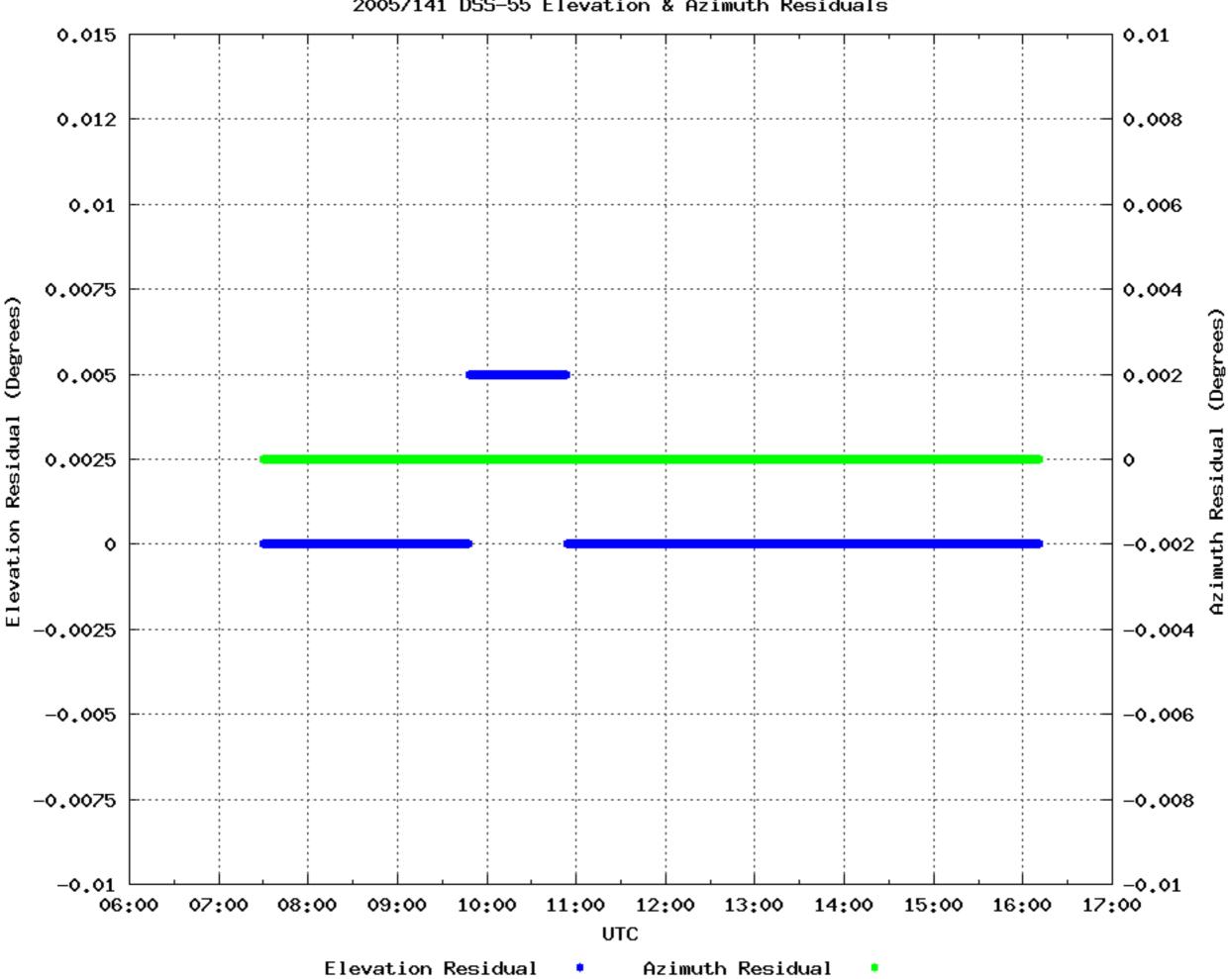


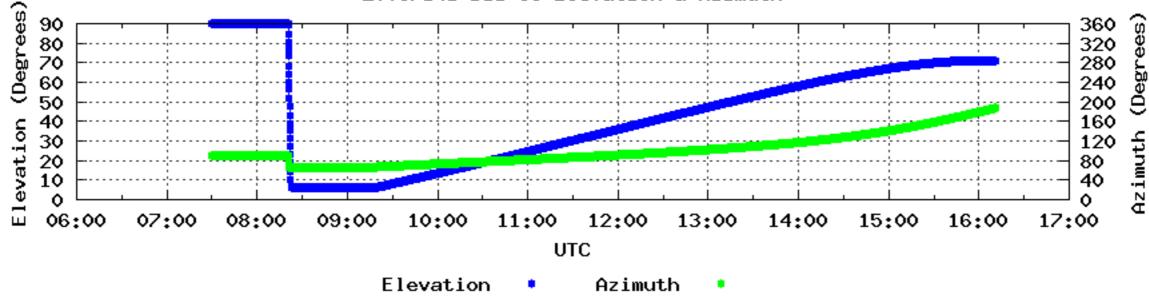






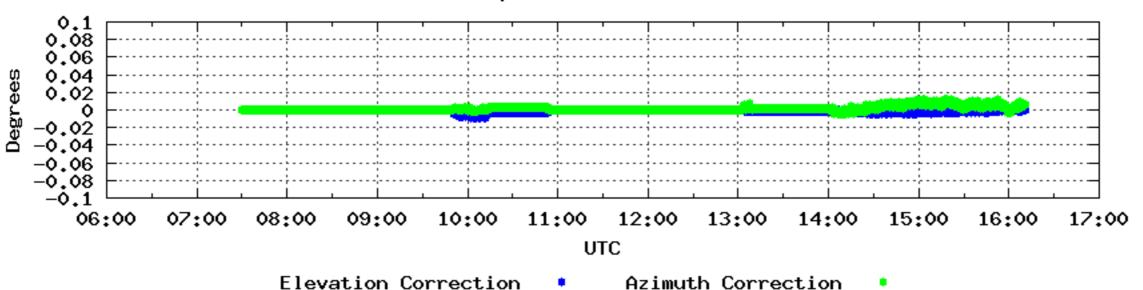






2005/141 DSS-55 Monopulse Elevation & Azimuth Corrections

Azimuth Correction



02. Carrier Power to Noise Spectral Density Ratio (Pc/No) and Residual Frequency

Top:

Carrer Power to Noise Spectral Density Ratio (M-1315, M-1815, M-2315, M-2815) filtered by Carrier Tracking Loop Status (M-1302, M-1802, M-2302, M-2802) categorized by Downlink Band (M-1245, M-1745, M-2245, M-2745) and Polarization (M-1267, M-1767, M-2267, M-2767)

Bottom:

Residual Frequency (M-1305, M-1805, M-2305, M-2805)
filtered by Carrier Tracking Loop Status (M-1302, M-1802, M-2302, M-2802)
categorized by Predicts Mode (M-1248, M-1748, M-2248, M-2748)
and by Downlink Band (M-1245, M-1745, M-2245, M-2745)
and Polarization (M-1267, M-1767, M-2267, M-2767)

03. X-Band - Measured Carrier Frequency, Predicted Carrier Frequency, and Residual Frequency

Top:

Predicted Frequency including Doppler Shift (M-1320, M-1820, M-2320, M-2820) categorized by Predicts Mode (M-1248, M-1748, M-2248, M-2748) and by Downlink Band (M-1245, M-1745, M-2245, M-2745) and Polarization (M-1267, M-1767, M-2267, M-2767)

Measured Carrier Frequency (M-1304, M-1804, M-2304, M-2804) filtered by Carrier Tracking Loop Status (M-1302, M-1802, M-2302, M-2802) categorized by Predicts Mode (M-1248, M-1748, M-2248, M-2748) and by Downlink Band (M-1245, M-1745, M-2245, M-2745) and Polarization (M-1267, M-1767, M-2267, M-2767)

Bottom:

Residual Frequency (M-1305, M-1805, M-2305, M-2805)
filtered by Carrier Tracking Loop Status (M-1302, M-1802, M-2302, M-2802)
categorized by Predicts Mode (M-1248, M-1748, M-2248, M-2748)
and by Downlink Band (M-1245, M-1745, M-2245, M-2745)
and Polarization (M-1267, M-1767, M-2267, M-2767)

04. Ka-Band - Measured Carrier Frequency, Predicted Carrier Frequency, and Residual Frequency

Top:

Predicted Frequency including Doppler Shift (M-1320, M-1820, M-2320, M-2820) categorized by Predicts Mode (M-1248, M-1748, M-2248, M-2748) and by Downlink Band (M-1245, M-1745, M-2245, M-2745) and Polarization (M-1267, M-1767, M-2267, M-2767)

Measured Carrier Frequency (M-1304, M-1804, M-2304, M-2804) filtered by Carrier Tracking Loop Status (M-1302, M-1802, M-2302, M-2802) categorized by Predicts Mode (M-1248, M-1748, M-2248, M-2748) and by Downlink Band (M-1245, M-1745, M-2245, M-2745) and Polarization (M-1267, M-1767, M-2267, M-2767)

Bottom:

Residual Frequency (M-1305, M-1805, M-2305, M-2805)
filtered by Carrier Tracking Loop Status (M-1302, M-1802, M-2302, M-2802)
categorized by Predicts Mode (M-1248, M-1748, M-2248, M-2748)
and by Downlink Band (M-1245, M-1745, M-2245, M-2745)

05. Carrier Power to Noise Spectral Density Ratio (Pc/No) and Carrier Power

Top:

Carrer Power to Noise Spectral Density Ratio (M-1315, M-1815, M-2315, M-2815) filtered by Carrier Tracking Loop Status (M-1302, M-1802, M-2302, M-2802) categorized by Downlink Band (M-1245, M-1745, M-2245, M-2745) and Polarization (M-1267, M-1767, M-2267, M-2767)

Bottom:

Carrer Power (M-1310, M-1810, M-2310, M-2810)
filtered by Carrier Tracking Loop Status (M-1302, M-1802, M-2302, M-2802)
categorized by Downlink Band (M-1245, M-1745, M-2245, M-2745)
and Polarization (M-1267, M-1767, M-2267, M-2767)

06. Carrier Power to Noise Spectral Density Ratio (Pc/No) and System Noise Temperature

Carrer Power to Noise Spectral Density Ratio (M-1315, M-1815, M-2315, M-2815) filtered by Carrier Tracking Loop Status (M-1302, M-1802, M-2302, M-2802) categorized by Downlink Band (M-1245, M-1745, M-2245, M-2745) and Polarization (M-1267, M-1767, M-2267, M-2767)

System Noise Temperature (M-1318, M-1818, M-2318, M-2818) categorized by Downlink Band (M-1245, M-1745, M-2245, M-2745) and Polarization (M-1267, M-1767, M-2267, M-2767)

07. Carrier Loop Tracking Bandwidth

Carrier Loop Tracking Bandwidth (M-1299, M-1799, M-2299, M-2799) categorized by Downlink Band (M-1245, M-1745, M-2245, M-2745) and Polarization (M-1267, M-1767, M-2267, M-2767)

08. Azimuth & Elevation Elevation Angle (M-0304) Azimuth Angle (M-0305)

09. Conscan Drive Status

Conscan Drive Status (M-0308)

10. Azimuth & Elevation Monopulse Corrections

Elevation Corrections (M-0815) Azimuth Corrections (M-0814)

11. Azimuth & Elevation Residuals

Elevation Residuals (M-0307) Azimuth Residuals (M-0306)

12. Elevation & Azimuth, Elevation & Azimuth Corrections, and Wind Speed and Direction

Top:

Elevation Angle (M-0304) Azimuth Angle (M-0305)

Middle:

Elevation Corrections (M-0815) Azimuth Corrections (M-0814)

Bottom:

Wind Speed (M-0388)
Wind Direction (M-0391)